
PORTBOOK.

MEDIA KIT 2020-21


JPDATED 11/26/19





PortBook was created for boaters by boaters and features businesses up and down the East Coast with special concentrations of businesses in Newport and Annapolis. Separate editions of PortBook are printed annually for Newport and Annapolis and include comprehensive maps of the ports, marine service listings, and visitor information. While the main focus of PortBook is marine services, we also feature restaurants, bars, and attractions, because even the most serious boater goes ashore now and again, and what better recommendation can you have than that of another boater?





Print

PORTBOOK Newport is the source for boaters in the Newport/ Narragansett Bay region. 16,000 copies are distributed annually at all marinas and marine services businesses participating in PORTBOOK, as well as at regattas and rendezvous, and Yacht Clubs, Harbormaster, Gateway Visitors Information Center, hotels and other key locations in the area.








16,000 COPIES PER YEAR

Get the app!

The FREE PortBook App is available on the App Store and Google Play and puts your ad in boaters' hands.









Online

PortBook.com has all the information from the print editions plus links directly to your website.

Print

PortBook is distributed all around the Newport and Narragansett Bay and at major regattas and rendezvous as well as at the Newport International Boat Show.





























FOR MORE INFORMATION, CALL: **410.216.9309**











FOR MORE INFORMATION, CALL 410.216.9309

spinsheet.com | proptalk.com | fishtalkmag.com | startsailingnow.com | portbook.com